# Open Soil Atlas

Citizen Science Project for

Testing and Measuring Soil Fertility in Berlin



Final Paper

Project Time: March - September 2021 Current Date: 31th August 2021

# TABLE OF CONTENTS

## Abstract

- 1. Introduction (Sara + Fabio and review of Ben)
- 2. State of the Art (Sara, Ben, Fabio)

#### 3. Soil protocols (Sara)

- 3.1 Citizen scientists engagement strategies: Workshops and Soil MeetUps
- 3.2 Online Platforms (sara, Fabio)

#### 4. Results (Sara, Fabio)

#### 4.1 Soil Tests results analysis

- 4.1.1 Types of green Areas analysed
- 4.1.2 Citizen Scientists Evaluation of Human Trash amount in the tested Areas
- 4.1.3 Soil Erosion
- 4.1.4 Earthworm Count
- 4.1.5 Soil Profile
- 4.1.5.1 Hummus Layer Presence
- 4.1.5.2 Evaluation Errors
- 4.1.6 Soil colour
- 4.1.7 Soil texture
- 4.1.8. Soil PH
- 4.1.8.1 Soil alkalinity and the problematics it represents
- 4.1.8.2 Soil acidity and soil fertility

#### 4.2 Impact assessment analysis

- 4.2.1 Description of Participants
- 4.2.2 Demographic
- 4.2.3 Background and motivation

## 5. Discussion

#### 5.1 Maps

#### 5.2 Parks

5.2.1 The infertility of soil

#### 5.3 Gardens

5.3.1 Community Gardens

#### 5.3.2 Allotment gardens

#### 5.4 Engagement and knowledge-sharing strategies

#### 5.5 Community building

## 6. Conclusions and further development

#### 6.1 Added value and impact of the research and data collection

- 6.1.1 Policy making
- 6.1.2 Academia
- 6.1.3 Community Gardens and agricultural spaces
- 6.1.4 Societal Education
- 6.1.5 Impact Assessment

#### 6.2 Outlook: Replicability and Scalability

- 6.2.1 Structure
- 6.2.2. Language
- 6.2.3 Calibration of Satellite data
- 6.3 Call to Action

## Notes

## Acknowledgments

## **Tables and graphs**

# **OPEN SOIL ATLAS**

# ABSTRACT

Soil degradation around the globe is growing at an exponential rate while speeding up climate change and impacting ecosystems' health. Governmental and societal decisions lack sufficient communication and engagement of the population around the importance of a healthy, living soil, its long-term ability to slow down climate change and the potential to restore ecosystems' health and integrity. This is partly caused by the absence of open datasets on soil and ecosystem health. In March 2021 the Open Soil Atlas started with the aim to face these problems by building a citizen scientist platform that collects soil relevant parameters in Berlin. For this purpose a soil-testing methodology was developed that includes 10 soil tests for gaining insights on 7 soil health indicators: amount of non-biodegradable litter polluting the landscape, erosion, biological activity, soil profile, soil colour, soil texture and soil pH.

Within the project time, 77 datasets were collected by citizen scientists. In a final analysis it was concluded that mostly all sites that are not being actively regenerated show a certain amount of soil degradation. As soil samples were taken only at specific points, they are still not representative of the overall state of soils of Berlin. Further testing is needed and the possibility for scaling up the results achieved in this 6-months accelerator are promising.

# **1. INTRODUCTION**

The degradation and destruction of ecosystems caused by human activities is taking place on a global scale. 60% of Earth's ecosystem has been degraded in the past 60 years. The exponential population growth along with the urbanization and industrialization have changed the way humanity interacts with the environment. <sup>1</sup> This has led to a disconnection to nature and a competitiveness on an individual, organizational and political level.

The Open Soil Atlas project aims to generate a biodiverse, self-sustaining and organically growing Soil Data Atlas, enriched by citizens working together to balance and heal the Earth.

Supported by the ACTION Team and a wide network of experts and cooperators. The Feld Food Forest community developed an open-source co-learning centre for the local community of Berlin. It consists of a website presenting guidelines in a textual and infographic form. Its overall goal is to educate the public and to raise awareness about soil fertility and the known correlations between healthy soil and healthy communities. This online material was combined with a series of free-of-charge workshops, where citizens were trained on how to make observations, test the soil, interpret results and draw conclusions. Combined with GPS locations, data about soil fertility have been then uploaded in a digital entry form, which, in the long term, will generate a high-resolution soil map of the city.

Our findings aim furthermore at providing policymakers and urban ecology initiatives with indicators as to which areas are best suited for urban agricultural purposes and which require remediation activities for tackling climate change related issues. This entire research and data collection process is made available in an open source way, so to be replicated and expanded in other cities worldwide, in order to engage different communities and adapt to the most needed analysis in new and different sites all over the world. The project builds on the Feld Food Forest citizen initiative and is promoted by its community.

# 2. STATE OF THE ART

In modern society there is a lack of awareness of the importance of soil health for mitigating climate change. Policy makers look for reliable data within the academic world, or refer to independent studies that are often involved with corporate interest, for generating policies that the environmentalists demand. During our direct cooperation with academics we have come to learn how large the current gap is between the need for topic studies and the capacities of academic institutions to support them.<sup>2</sup>

For instance, there are few studies concerning the uptake of heavy metals by edible plants in ex-industrial or urban areas, and these studies do not cover wide geographical areas. To put it simply, there is a lack of data at the scale necessary to tackle soil pollution in diverse areas <sup>3</sup> with different contamination and soil degradation histories.

Academics themselves, even when they achieve funding and find cooperation for specific studies, struggle to obtain legitimate permission to conduct scientific surveys at the level their knowledge and laboratories could support for producing updated data. <sup>4</sup>

Open data, on which to base and relate independent studies, are often out of date, based on single studies dating back decades <sup>5</sup>. They may be periodically updated, however this is not often new, widespread ground surveys done in the field by trained professionals. Rather these updates are often extrapolated in a speculative way from sparse new measurements, low-resolution satellite data, and through machine-based predictions. or approximated at too big scales to realistically inform the urgent interventions needed. <sup>6</sup>

As a consequence of this, climate-change and soil-remediation policies tend to dismiss citizen-engagement initiatives, while shifting the solution of pollution-related issues towards potential private investors, and leaving the engaged public disempowered and uninformed. What could support effective bottom-up strategies to tackle issues related to pollution and environmental regeneration ends up in a loop between political rhetoric and corporate interests.<sup>7</sup>

A solution to the issue of soil data quality and data dissemination can be found in citizen science. This is a nascent field for soil science, because soils can be complex to measure, requiring a high level of expertise. Nevertheless, several recent studies have indicated the high potential for citizen science in this realm. <sup>8</sup> Furthermore, open source data -- not held by private companies or academic institutions can better inform the public and increase support in a feedback loop growing the database.

The main goal of the Open Soil Atlas accelerator has been to conduct an ecological- measurement campaign: Soil-relevant environmental data have been gathered by citizen scientists, trained through workshops and engaged in the discourse about urban soil health. These Data have been uploaded into the Epicollect App. The resulting datasets can be used for visualization of soil maps, teaching, student projects, as a base for further research and ultimately for policy decisions regarding soil remediation. During the data collection process citizens have interacted with ecosystems and soils, while creating awareness about

landscape degradation, different land-uses, biological processes and the importance of protecting natural cycles and ecosystems. Aim of the project is to help shift societal norms toward a healthier environmental, social, and economic sustainability.

# **3. SOIL PROTOCOLS**

Our soil testing protocol is the result of an accurate selection of 10 simple soil tests, studied during our initial research. <sup>9</sup>

The tests have been organised to be easily accessible and presented within workshops engineered by the OSA Workshop department. <sup>10</sup> The selected tests train the citizen scientist bringing her/him handin-hand through a journey of observation, starting from the outest zoom of a satellite view of the chosen area, then guiding her/his gaze towards the surrounding landscape and its characteristics, then inviting to observations at the surface of the soil where s/he is standing and only afterwards inviting to dig a hole and learn how to collect data about the fertility of this soil.

The information these tests teach to collect are about:

- -GPS Loaction,
- -Land Use
- -Anthropogenic Impact (in terms of non-biodegradable human litter)
- -Soil Erosion
- -Biological Activity
- -Soil Profile
- -Soil Colour
- -Soil Texture (ribbon method)
- -Soil Texture
- -Soil PH

A detailed Soil Protocol is presented in **Table 01**.

## 3.1 Citizen scientists engagement strategies: Workshops and Soil MeetUps

**Workshops**: Our workshops aimed at inviting the participants to connect with their senses (view, touch, hear, and smell). The first toolkit they needed to feel empowered to become citizes scientists, therefore, was based on the discovery of what all of us already have at hand all the time. A kitchen-tools toolkit was then revealed as our zero-waste, effordable and accessible physical kit to bring to the sampling area for creating their open air laboratora. Technology was the third element of the toolkit: with the use of a common smartphone the users could integrate the collected information with precision GPS location and take pictures of their samples.

Due to the pandemics and Lockdown situation at the beginning of 2021, the first three workshops took place online. The platforms used were:

-Video Conference Platform: Jitsi (March); Zoom (April and May)

-Interactivity and Design: Miro

-Showcase of detailed soil protocol: Notion page of OSA (March and April) and User Manual PDF (from May on).

For a detailed description of the online workshop protocol, see **Table 02**, and find a copy of the printable version of our User Manual on **Table 03**.

In June a workshop with the students of a 4° class (between 9 and 11 years old) took place in the district of Neukölln, where also most of the team lives and works. In July, 2 workshops a week were offered by the driver of the OSA Workshop Department with the support of the Networking and Outreaching department for wht concerns online visibility and invitations. In August, only representative meetings to spread the word about the project and gather and celebrate the citizen scintists community took place. These events have been key to the consolidation of the relationships the OSA team has collected in the last 6 months ad in perspective of a follow up and scaling up of the project after the end of the accelerator.

**Soil Meetups:** started on May 1st, and were aimed at supporting an effective data collection: The response of citizens with a single online appointment for free-learning of the soil protocol was satisfying (16 participants in March, 17 in April and 7 in May) but didn't lead to any data collection. We attribute this to the difficulties posed by the security measures to be respected when in public spaces, and to the different empowerment impact of a theoretical introduction to the subject -for as much as accompanied by visual examples and Q&A sessions- and the actual clarity only accompained praxis can offer.

**Soil Ambassadors**: The aim of this strategy was based on the attempt for a snowball effect to spread out circles of knowledge:

First hand trainees involved in direct training with our facilitator were introduced to citizen science through our soil-testing-protocol during a live meeting. Their role wanted to then become the one of an empowered knowledge-spreader multiplying our outreach strategy in a concentric and progressive expansion. The Epicollect tool, our online platform on Notion, our User Manual Guide and our Telegram Chat were the tools made available for networking, exchange about soil-testing excursions plans in the city and experience sharing. <sup>11</sup>

## 3.2 Online Platforms

**Notion**: We have created a project-space with the online tool Notion. It became our online educational platform, where the citizen-scientists engaged by our workshops could get involved in the discussion about soil, share knowledge, deep-dive into our selected and inclusively translated for broad public soil-testing methods, find graphical examples and links to other sources and tutorials about the subject. For our internal work, we tried to use it as an internal organisational tool. It has been used as well for communication with the public, along with our social media platforms (mainly Instagram and Twitter, along with targeted E-mails to the participants to respond to their specific interests and questions) and for representation of Open Soil Atlas.

**EpiCollect**: Citizen Scientists used EpiCollect to upload the results of their Tests. The questions they were invited to answer were aimed at training visual, haptic, acoustic and olfactory engagement with some of the very physical aspects of soil, which, if informedly red, give out a lot of information about its fertility. The App acted as an interface: translating the citizen scientist' sensorial experience and personal evaluation into

consistent data. This data was then downloaded and visually elaborated for driving conclusions. The Dataset was then uploaded on a .cvs format into a google sheet and processed for data visualisation. Map elaborations are the result of graphic work based on the Leaflet access of OpenStreetMap, embedded in Epicollect combined with further manual graphic elaboration by the OSA R&D department.

**Coney**: coney has been used as a user survey tool for the OSA impact assessment. The visualisations in **Table 04** were as well elaborated by this tool.

**Webpage**: The webpage of our supporting community Feld Food Forest hosts a page solely dedicated to the Open Soil Atlas project, where fans of the mother project can find indications on how to join the Open Soil Atlas practical-education offer.

# 4. RESULTS

Within the project timeframe of six months a total of 77 datasets were uploaded by citizen scientists around Berlin. These dataset can give a broad overview about the soil fertility and degradation and different points around the city. Nevertheless, the datasets represent point data for specific locations in Berlin and are not representative for identifying the overall soil quality of the city.

For a visuslisation of the following results, see **Table 04**.

26.08.2021 - 77 Datasets uploaded Table 3 Collected Data visualization

## 4.1 Soil Tests results analysis

#### 4.1.1 Types of green Areas analysed

Of the 77 soil samples, the most have been taken in park areas (41,5%); second in rank of testing area choice come community gardens (31,8%); Cemeteries and ex-cemeteries are present as a third choice of tested area (9,2%). <sup>12</sup>

3,1% of the samples have been collected in allotment gardens, 10,8% in private gardens and 1,5% in an otherwise unspecified different type of area. 0% of the tests were conducted in forest areas.

## 4.1. 2 Human Trash amount in the tested Areas

3,9% of the tests were conducted in areas where the anthropogenic impact in terms of human litter (non biologically deteriorable) was considered massive; 41,6% gouged the trash covering the ground as relevant, 54,5% found it negligible. <sup>13</sup>

## 4.1.3 Soil Erosion

46,8% of the sampled soils were surrounded by little or no eroded Hummus layer on the landscape. 32,5% found a slightly apparent soil erosion; 20,8% found the surrounding Humus layer very eroded or even completely absent. <sup>14</sup>

## 4.1.4 Earthworm Count

This parameter is important for citizen scientists to understand the vitality of biological activity and its key function in soil regeneration. Earthworms are the fastest decomposers of biomass and the humus they produce is one of the best natural fertilizers Nature has engineered.

The record for Earthworms count is unsurprisingly held by a community garden project, where the soil is being regenerated for one year by an engaged community of neighbours and engaged gardeners, thanks to the community's connections for importing organic matter on top of previously desertifying urban soil. Holder of this record is Gartenlabor, in the Northern part of Neukölln. Here, 24 Earthworms have been found within a volume of 20 cm3. Second in rank is another urban gardening project, where, like in the first one, edible and friendly plants are being planted in companion-clusters directly in the ground. Here, in Fischerstraße Kiezgarten, 11 Earthworms have been counted in the same volume of soil. The 3rd position on this podium goes to a high-bed composed by sole anthropogenic humus in a depth 0-80cm. In this high bed in Himmelbeet, in the northern district of Wedding, 8 earthworms were counted. Only another sample presented a non-worrying finding, with 5 Earthworms counted in the allotment garden area of Kolonie Stolz von Rixdorf, in the east Friedrichshain district. 52,6% of the conducted tests gave the worrying results of finding 0 Earthworms working the earth. As you can see in Table

## 4.1.5 Soil Profile

#### 4.1.5.1 Hummus Layer Presence

In 53,9% of the samples no distinguishable humus layer was found. The remaining 46,1% recorded the presence of Humus on top of the A Horizon.

#### 4.1.5.2 Evaluation Errors

At a backend analysis (Observation of the photo documentation collected for each sample's soil profile) 4 Soil Samples (3,1%) appear to have recorded a difference in soil colour that doesn't correspond to Humus Horizon presence. (Test Nicknames: Allmende Kontor Rot Kompost; trash baumscheibe; Wolf ring Park 15/7/2021 Nördlich Springbrunnen Buschgebiet; Wartenburg).

## 4.1.6 Soil colour

The general carbon content of the soil of Berlin can be red by the darkness of its colour: The closest to black, the more carbon it contains. Our findings reveal a general richness in carbon content, ranking as following: 42,1% Light black, 28,9% dark brown, 18,4% light brown, 3,9 dark black, and 1,3% yellow.

This carbon content when combined with soil compaction, signs of erosion, poor biological activity and the absence of a covering humus layer (O Horizon of the topsoil) will be eventually released in the atmosphere and add to glasshouse gasses. On compacted or tilled soils, where micelia, earthworms, nematodes and other important microorganisms of the Wood Wide Web cannot thrive, bacteria proliferate rapidly and easily, unopposed by other established biotopes that could limit their expansion. Bacteria overpopulate such soils, emitting immense quantities of CO2 as a consequence of their nutritional cycle. This is why unhealthy soils potentially emit CO2 in the atmosphere, rather than realizing their huge potential as carbon-sponges and locking carbon into healthy and growing ecosystems.

## 4.1.7 Soil texture

Berlin is known for being characterized by a very sandy soil. This contributes to the rapid rainwater drainage towards the underground waterways and lakes on which the city builds. Our results confirm this observation easily observable with the naked eye. In fact, the soil texture that was mostly detected is a type of loamy sand (46,7%). Toghether with the 2,7% of findings detecting pure sand, types of sand have been found in approximately 1/2 of the samples tested for soil texture (49,4%). The remaining 50,6% are types of loam. Loam is a soil with roughly proportioned content of sand, silt, and clay. Along with our soil protocol, these proportions have been grouped in more defining cathegories of soil textures: 17,3% silty clay loam, 9,3% sandy sandy loam, 6,7% sandy clay loam, 6,7% silty loam, 2,7% clay loam and 2,7% loam.

## 4.1.8. Soil PH

Of the 77 collected samples,16,9% gave a very alkaline PH result to the vinegar test, aimed at measuring the approximate basicity of the soil. 46,8% gave a slightly alkaline result and only 36,4% gave a possibly neutral result (no fizzing of the soil sample when mixed with an acidic reactor: Vinegar).

#### 4.1.8.1 Soil alkalinity and the problematics it represents

These results draw a picture where 63,7% of the tested samples appear unsuited for average plant growth. See the discussion about soil fertility for details about these results.

#### 4.1.8.2 Soil acidity and soil fertility

In case of negative results to the vinegar test, our citizen scientists were invited to follow up verifying if the soil presented a neutral or rather acidic PH. This can be done with any basic reactor. For the accessibility of our "kitchen tools based toolkit" we chose to invite to make this experiment with baking soda. Such results were found in 28 Tests, representing the above mentioned 36,4%. Of this 36,4%, 64,3% samples were found to present a neutral PH (No reaction with either of the two substances) and only 35,7% presented a slightly acidic PH value. This latter is the most suitable for most plant growth. Of the 77 tests conducted, therefore, only ca. 10 gave results that can be interpreted as good soil fertility potential.

## 4.2 Impact assessment analysis

The impact assessment was conducted to measure the effectiveness of the project activities and decisions made. Before starting with this project a canvas for impact assessment was filled out and the goals, areas of impact and dimensions were defined. Open Soil Atlas designed a survey to define the baseline situation of the participants. Another survey at the end of the accelerator was conducted and will be validated.

#### 4.2.1 Description of Participants

Graph 1 - 22 show the results of the demographic and motivational survey conducted with the online tool Coney. The survey was sent to the participants before conducting the soil tests to get to know them better and understand the general background and motivation of the citizen scientists while measuring the possible impact on individuals. In total 22 participants started the survey and of these 14 have completed all questions.

#### 4.2.2 Demographic

See **Table 05** for details on: **Graph 1** identifies that 15 women conducted the survey. Most of the participants were between 25 and 60 years old (**Graph 2**) and from Germany (17). Apart from two participants all participants have either a high school (6), bachelor's (6) or master's degree (6). (**Graph 3**) <sup>15</sup>

#### 4.2.3 Background and motivation

The results of the Coney survey underline that the majority of participants didn't have much knowledge about soil before (**Graph 7**) and weren't conducting soil tests prior to the project (**Graph 12**) but were motivated to learn more about soil fertility (**Graph 9**). The participants joined the Open Soil Atlas project to learn more about soils (**Graph 8**), do something new (**Graph 10**), feel good while doing something good (**Graph 13**), improve skills (**Graph 14**), do something meaningful (**Graph 15**), and to meet new people (**Graph 17**). It can be stated that mostly all participants didn't expect any return for their participation in the Open Soil Atlas project (**Graph 16**).

# 4. DISCUSSION

## 5.1 Maps

The map shows a lack of collected data in the western part of the city. The initial focus of fully covering the urban area faced challenges in applying the methodology designed by the OSA Networking and Outreaching Department. Although the project's KPI of full geographical coverage has not been achieved, the application of different outreach approaches showed that the promotion of Open Soil Atlas to individuals and communities had to be supported by a network of contacts and alliances throughout the city. Approximately 80% of the initial map coverage KPI (100 soil samples spread out throughout the whole city area) has been achieved and the remaining 20% was included in the Data Quality Assurance Document as a predicted range of error.

## 5.2 Parks

Lacking satisfying findings for what concerns biological activity and Hummus layer presence. The latter is characterized by a dark colour -O Horizon- between 0 and -10cm, progressively changing into a lighter colour between -10 and -30 cm of depth, when shifting towards the A Horizon -topsoil- and eluviation Zone -E Horizon- before showing another change in colour when touching Subsoil -B Horizon-.

Berlin soil is famously sandy. Its often recorded dark colour reveals its high carbon-content. This carbon, though, is mostly present in a mineral state (e.G. car pollution deposit. Organic matter in these cases gets atomized by mechanical friction instead of by the biological activity of important decomposers like earthworms. Draughts VS floods and evident desertification impede Carbon sequestration into healthy or at least long-living ecosystems.

Carbon atoms are so made available for restitution to the atmosphere, adding to air pollution. So basically, the green lawns of a frequented park represent at a microscale already a sort of desert.

#### 5.2.1 The infertility of soil

The soil examined in the berliner parks has proven to be as well highly compacted. Where people constantly walk, play or dance, where heavy machines are frequently used to export organic matter like grasscut, dying wood and autumn leaves, the soil is compacted, desertifying in front of our very eyes. Soil compaction impedes the progressive absorption of water into the landscape and its slow release to plants and microorganisms. These soils, even if they look like green and healthy fields on the surface, work instead like sealed soils: Rainwater flows on the surface, rapidly increasing in speed and erosive power, washing away the minimal soft humus produced by the activity of the few present microorganisms. When these heavy rains ceise, all water and newly built Humus Layer rapidly leave the landscape. The left superficial humidity evaporates quickly. Almost no water is kept available for plant, fungi or microorganic-networks growth. The unusual quantity of superficial flowing water lands then onto the sealed urban soils (concrete, asphalt and pavings), potentially flooding Berlin's underground infrastructures and creating apocalyptic damages like we could observe for example during the floods in the central-northern european area during Summer 2021.

## 5.3 Gardens

#### 5.3.1 Community Gardens

Where it is allowed or at least temporarily tolerated to intervene with plant activity directly in the soil, and where there is a special attention for promoting biodiversity and inclusiveness in the garden-system, we clearly found a thick layer of topsoil covering the typical drainy sand that characterizes Berlin's geology. Here earthworms thrive and plants prosper, supported by the network this healthy soil promotes. Healthy topsoil works like a living being. It breathes, it is immensely biodiverse, lets water flow and microorganisms prosper, evolve and adapt. It captures CO2 from the atmosphere and locks it into living beings which, as long as they live and grow, are going to accumulate more and more carbon molecules within themselves, sequestering them from the air we breathe.

In the typical Berlin based community garden case study, it is not allowed to plant directly into the ground.

One of the compromises urban gardeners in Berlin cannot avoid to face sooner or later, is the pollution of the soil. It is supposed to be so high and so diffuse, that no healthy food is supposed to be able to grow from there. Rats invasion is another strong argument used by policy makers against the responsabilisation of citizens about the maintenance of green spaces in the city. These two arguments have been circumvented using some of the high bed technique's stacked functions. A higher plane from the floor avoids massive rat invasion and its pests accessibility in general. Above that, The soil in high beds can be 100% controlled, monitored, changed and defended. A sort of isolation in situ, instead of in a glasshouse -which isolates plants as well from the air and even the daily rhythms thanks to artificial lightning, not only from the soil and water like a high bed.

#### 5.3.2 Allotment gardens

"Allotment gardens didn't take place so much in groups. It was more privately interested people, working in different gardens, who took part. They liked it as a useful tool to observe and understand the conditions of their surroundings.

The workshops helped for adult environmental education and raised awareness about permaculture principles and regenerative ways of interacting with the landscape.

The participants were as well curious to know more about soil contamination, especially in the city area"

## 5.4 Engagement and knowledge-sharing strategies

Our soil testing protocols received an overall positive feedback. The simplicity of the tests was welcomed as an easy and accessible way to learn how to understand the health of soils and how to support healthy ecosystems wherever soil is present and factually or potentially hosting plant growth. Our workshops contributed to environmental education and raised awareness about permaculture principles and sustainable ways of using land. Permaculture is a holistic land management philosophy. Its revolutionary self-sustainability and the potential empowerment and autonomisation from the commercial consumerbased cycles that support the food chain in cities, make it still inaccessible: permaculture courses are usually very expensive and therefore exclusive. Offering such knowledge in a round-table format. Furthermore, a lot of interest has been shown in better understanding the possibilities to improve the state of the ecosystem in urban areas. <sup>16</sup>

## 5.5 Community building

The role played by relationships among the OSA team and newly engaged citizen scientists interested in urban soil has been of support for the development of the community around the citizen science we tried to develop and devulgate, making human relationships and citizen empowerment an important factor among the results we have achieved as a whole. The strategy of the OSA Networking and Outreaching Department during the first months of the accelerator has continuously adjusted. The response showed interest in the project particularly within the urban garden communities and supporter networks in the districts of Neukölln, Friedrichshain and Wedding, which represent the central eastern part of the city.

# 6. CONCLUSIONS AND FURTHER DEVELOPMENT

Urban areas in general are characterized by a strong horizontal and vertical heterogeneity of soils. The results obtained during the Open Soil Atlas project show a diverse spectrum of site specific ecosystem and soil conditions. However, chapter 4 (Discussion) outlines that the soils tested in Berlin are in general identified by low fertility, with a high sand content (46,7% loamy sand, 6,7% sandy clay loam, 9,3% sandy loam, 1,3% sandy clay, 2,7% sand), low or no topsoil layer (53,9%), low or no presence of worms (52,6%) and polluted by trash (45,5%).

## 6.1 Added value and impact of the research and data collection

During the development of the accelerator, several beforehand unpredicted factors revealed the importance of such research and the key role of citizen science in the urgently needed societal transformation for what concerns diffused climate change tackling. Important actors in the city have been outreached by us and academics and experts have contacted us, finding us thanks to our online and local visibility, and have added valuable insights to our research.

#### 6.1.1 Policy making

Overall, our analysis of the results shows that the soil fertility in Berlin is low and in need of regeneration. This has been communicated and agreed on by many stakeholders of different sectors that were included in the research, and it is shown by the data we visualize in Table 3. While extending the outreach of the findings that soils around Berlin are in need of improvement a wide range of people including politicians and policy makers are and can be reached. While providing a growing set of data and information about soil pollution, degradation, and the need for soil health restoration it is aimed to incentivise evidence-based decisions. Within the project implementation time of 6 months an outreach and network team focused on strategically reaching out to politicians and policy makers.

#### 6.1.2 Academia

The strategies implemented during the six-month accelerator by the communication and outreach and networking teams allowed the qualities of the Open Soil Atlas project to be visible in different fields of academic research. In particular, the concern to investigate the relationship between soil, city design and urban social-ecological transitions was confirmed by the interest of some ongoing academic studies. The interdisciplinary master seminar "Soilidarity" <sup>17</sup> (Humboldt University of Berlin, Faculty of Geography), coordinated by Dr. Laura Kemmer and Prof. Sandra Jasper, integrated the Open Soil Atlas methodology to theoretically and in practice explore the soil from the engagement perspective of citizen scientists, by highlighting the role of counter-mapping in the analysis of the urban environment. With the intention of tracing how the role that citizen scientists have contributed to some fundamental mapping of the city of Berlin <sup>18</sup>, the Open Soil Atlas team was called upon to develop a workshop <sup>19</sup> with students from the "Soilidarity" seminar in which lectures were integrated with practical activities to recognise the extreme variability of soil qualities in spaces not normally mapped in institutional cartographies. The workshop was carried out through the test of three different locations within a limited area with a strong multifunctional

vocation and characterised by different natural assets.

The collected data aimed to discuss the different soil qualities according to varying spatial uses and management. The soil analysis was accompanied by a meeting with a number of citizens responsible for green care practices in the survey area. In this way soil was investigated not only as a matter from which taxonomic data could be derived but as a field of exploration of social and ecological unity. How the survey approached by Open Soil Atlas can be extended to academic research in different international contexts was verified in the interest in the project of Prof. Ana Luiza Nobre (Department of Architecture and Urbanism at the Catholic University of Rio de Janeiro). As part of the research "Tanto chão" ("So much ground") <sup>20</sup> Prof. Nobre repositions the investigation of urban soil in the Brazilian context through the relationship of built spaces and ground, extending the reflection to today's debate around the concept of the commons. Open Soil Atlas was reported as one of the projects in line with this study. <sup>21</sup> The attention devoted by academics to the Open Soil Atlas project during the six-month accelerator indicates its possible application within multidisciplinary research. It also sheds light on how soil health is incrementally considered as a multi-dimensional element within the analysis of the city, which intersects ecological, social, political and spatial questions.

#### 6.1.3 Community Gardens and agricultural spaces

The aim of this research was to include a diverse group of people, among which horticulturists and community gardens experts around Berlin (see list of gardens in Acknowledgements). Community gardens are a point or encounter for citizens and a social gathering space for everybody to connect, learn and engage with food production and care for agriculture as a key factor for socialization around survival necessities. During the project, gardeners from several berliner community gardens were invited to join our research hosting workshops, hosting advertisements of our activities on their networks and social media channels and physically helping gather data joining collective actions.

#### 6.1.4 Societal Education

The data and results out of the project will help to build the base for actionable recommendations and educational resources. The goal is to translate these outcomes into a clear and easily understandable message in different languages. This will be used to inform citizens not only about the state of the soil and ecosystem health but also about clear actions and suggestions for restoring and improving natural systems. The strategy and methods for societal education still need to be defined.

#### Here is a list of potential steps towards societal education:

-Cooperating with a non-governmental organisation (NGO) by producing knowledge resources that are shared with their network

-Using Notion as a knowledge library to inform about soil degradation and solutions

-Visiting educational spaces (schools, universities, etc.) and host workshops, lectures and classes about the ecological value of soils

-Attending public events and representing the Open Soil Atlas project

-Creating regional soil working groups that meet on a regular base to collectively find solutions for the soils surrounding them

#### 6.1.5 Impact Assessment

The impact of the OSA accelerator has been assessed by collecting feed-back from the users of our platform and the citizen scientists and members of our community. For insights about this subject, see table 5.

## 6.2 Outlook: Replicability and Scalability

The Open Soil Atlas project took the urban border of the city of Berlin as a case study site, in order to obtain results representative for an urban area. Certainly with the start of the project the mission was to create replicable frameworks for the project management, organizational structure, decision making processes and the soil testing protocol. Especially the soil testing protocol and data collection methods are designed in a way that they can be adapted to soils and ecosystems on a global scale.

#### 6.2.1 Structure

The soil protocol has a flexible application architecture that allows it to be expanded with research, testing methods and features. The current soil protocol consists of a list of proposed soil testing methods that cover general soil properties and soil health indicators. Further research and development is needed here to validate and verify the chosen methods regarding their relevance to represent meaningful indicators for soil fertility and soil degradation. These indicators can differ between climate zones and therefore, the soil protocol structure is suggested to be flexible and adaptable to be used for different contexts.

#### 6.2.2. Language

Currently the soil testing protocols, surveys and project information are available in English and German. To extend the outreach of the soil testing protocol and reach more citizens on a global scale further work needs to be done to cover as many different languages as possible.

#### 6.2.3 Calibration of Satellite data

The collected data by citizen scientists is referred to as ground truth data. Ground truth data is defined as real or true data provided by field measurements and direct observations. This data is important for the calibration of remote sensing data and Geospatial information systems (GIS) as it is used for the correction of datasets by validating sensor and system performance. <sup>22</sup> Open Soil Atlas's vision is to share the data freely to improve systems that strive for global restoration efforts. For this purpose the Team has been in touch with Restor and Climate Farmers:

"Restor is a map-based, open-source platform created so that people can better plan, manage and monitor restoration projects. The locations of more than 50,000 restoration and conservation initiatives are now registered on the platform."<sup>23</sup>

"Climate farmers is building the infrastructure to support a large-scale transition towards regenerative practices by implementing and supporting self-regulating systems that protect biodiversity while producing healthy and nutritious food." <sup>24</sup>

## 6.3 Call to Action

The research and work out of this project can and should be used by anyone interested and motivated in starting up a citizen science project anywhere in the world that focuses on teaching the collection of soil health relevant parameters.

Here are some **facts about the potential of soil regeneration through socially inclusive activities**. Such activities have proven to rapidly and effectively contrast climate change related issues and improve societal reliability:

-Carbon sequestration from the atmosphere into living soil

-Water retention, draught and flood mitigation

-Biodiversity enhancement and promotion of species co-evolution and adaptation in times of climate change.

-Diffused Urban gardening has the potential to solve many mental health issues and improve societal reliability

-The reconciliation of humans with Nature within cities can simply start by educational inclusion and training to observation

-Gardening should be considered as a human right

-Holistic Understanding adaptable and applicable to other fields in life, survival of our species within climate change.

-Synergic thinking instead of competitive dynamics inspiration.

For more information about our ongoing co-work, please visit our Feld Food Forest webpage <sup>25</sup> and our online educational platform. <sup>26</sup>

## NOTES

(1) https://www.theworldcounts.com/stories/impact-of-ecosystem-destruction

(2) Dr. Jennifer Schulz, PhD Landscape Architecture, project manager of the food forest garden project in Britz, Berlin Neukölln, and developer of successional regenerative agroforestry plant-companion agroforestry techniques. Online interview about possible cooperation with OSA R&D and N&O working groups, April 2021

(3) e.g., Khan, A., Khan, S., Khan, M.A. et al. The uptake and bioaccumulation of heavy metals by food plants, their effects on plant nutrients, and associated health risk: a review. Environ Sci Pollut Res 22, 13772–13799 (2015). https://doi.org/10.1007/s11356-015-4881-0

(4) M.Sc. Kolja Thestorf, PhD candidate at Mathematisch-Naturwissenschaftliche Fakultät | Geographisches Institut, HU Berlin, during the seminar about Soil Mapping where OSA PM and R&D were invited to share input with students on research.

(5) Almost all information on Berlin's soil is from one doctoral thesis from 1987: Grenzius, R. 1987:

Die Böden Berlins (West), Dissertation, Technische Universität Berlin, 522 S. https://www.berlin.de/umweltatlas/en/soil/soilassociations/1990/literature/

(6) Dr. Ben Purinton, AG Geologische Fernerkundung, Uni Potsdam, about Berlin's Soil Quality Maps and Citywide open source maps during a co-work session with M.Sc. Sara Busnardo, head of the OSA Workshop Department. OSA Research & Development Working group, March, 2021.

(7) Shared experience of the Feld Food Forest community between 2019 and 2020. Data about the soil pollution surveys outsourced by the Senate of Berlin to the corporation GrünBerlin GmbH about the contamination levels in the soil of the ex-airport Tempelhofer Feld area "alte Gärtnerei" were not to be found on their Open Source Platform as required by law. In cooperation with Prof. Kaupenjohan, head of the Soil Science Department of Technische Universität Berlin, the FFF community complied with the invitation by GrünBerlin GmbH to propose a soil-testing strategy to help accelerating the accessibility to the area and explore permaculture-based regenerative techniques. The proposal was rejected as an input to the funded work of Grün Berlin GmbH. The motivation was that such strategy was exploring urban gardening based soil regeneration only, not including other people-to-land parameters required by law for the access of the public to the area. As a result of this active engagement, at least, the partial existing Data collected as early as 2012 were uploaded on the open source platform. The FFF community was invited to independently look for fundings to support their proposal and in any case, alerted about the delaying ongoing process to first conclude the necessary surveys GrünBerlin GmbH had started 8 years before and not yet brought to conclusion. Current commissions for the finalisation of these surveys are still not in place at today's. This pushback was one of the key generators of the Open Soil Atlas Project.
(8) e.g., Maynard, JJ, Salley, SW, Beaudette, DE, Herrick, JE. Numerical soil classification supports soil identification by citizen scientists using limited, simple soil observations. Soil Sci. Soc. Am. J. 2020; 84: 1675– 1692. https://doi.org/10.1002/saj2.20119
(9) Main sources for the selected soil tests are:

- Forest Gardening in Practice: An Illustrated Practical Guide for Homes, Communities and Enterprises Taschenbuch – 20. April 2017

-Soil testing methods, Global Soil Doctors Programme\_A farmer-to-farmer training programme. FAO, Food and Agriculture Organization of the United Nations, Rome, 2020.

(10) M.Sc. Sara Busnardo, Architect and sustainable urban designer; co-driver of the OSA Research & Development Department and driver of the OSA Workshop Department. Her soilcare workshops which inspired the OSA ones are summarized in a booklet, shared on the open-source Feld Food Forest community archives: https://drive.google.com/drive/ folders/1QMXr7e7eLFYS1rx2Da6xfktR9wGFWDmp?usp=sharing

(11) Our first and most enthusiastic Soil Ambassador is Miss Birgit Sanders and deserves a mention for her engagement, outreach and experience, which are shared by her personally during an interview in our OSA's final video-report.

18

**(12)** In this regard it is worth mentioning that this specific choice reflects a specific contemporary urban development trend in the city of Berlin, and more in general in Germany: Cemetery areas are being progressively dismissed because of two main factors: First of all, the general acceptance of cremation as mourning ritual, because of its economical and spatial benefits. Secondly, urban development policy-making and an actively engaged population are pushing for more living space within the city centre. The potentially excellent good quality of the soil derives by a German regulation impeding to use any kind of pesticide within areas considered sacred. The diffused growing Urban Gardening movement welcomes these factors as great opportunities for re-using ex-cemetery areas for urban gardening as a reconciling practice improving mental health and community belonging projects and, more in general, sustainable educational approaches to holistic and circular cycles.

Sources:

-https://www.dwenteignen.de/was-wir-fordern/

- https://www.meinkiez-meinfriedhof.berlin.de/

- https://www.berlin.de/sen/uvk/natur-und-gruen/stadtgruen/friedhoefe-und-begraebnisstaetten/

**(13)** This parameter mainly indicates the preference of our citizen scientists for areas of potential urban gardening interest and it is not necessarily indicative of the hygienic conditions of the urban green areas in Berlin.

(14) The evaluation was instructed by three graphical examples training the eye of our citizen scientists to recognise signs of erosion like uncovered tree root, uncovered ground, soil compaction and consequent superficial water overflow.

(15) See results of Coney survey on Table 05

(16) Fenja Freiin Grote, from the OSA Network and Outreach department, interviewed about the impact of Soil Meet Ups which took place in allotment gardens, July 2021.

(17) Masters Seminar (Summer Semester 2021): Soilidarity: Exploring human-environment relations in Berlin 'from the ground'. Academic fields involved: Urban Geography, Gender Studies, Global Change Geography

(18) From the earliest studies in Urban Ecology to the most recent cartographies of natural community spaces.

Sukopp, H. and Weiler, S. (1988). Biotope Mapping and Nature Conservation Strategies in Urban Areas of the Federal Republic of Germany. Landscape and Urban Planning, 15(1-2), pp.39–58.

Lachmund, J. (2014). Greening Berlin. the co-production of science, politics, and Urban nature. Cambridge: The Mit Press. Kollektiv Orangotango and Transcript (Firm (2019). This Is Not an Atlas : a Global Collection of counter-cartographies. Bielefeld: Transcript Verlag.

(19) Workshop organised on 16th June 2021, coordinated by Elena Ferrari (PhD candidate in Urbanism at Iuav University, Venice, Italy) with Anna Verones, Fenja Freiin Grote together with students Arne Thiemann and Ronja Senkpiel from the Soil Science Department of the Humboldt University of Berlin.

(20) The project is supported in the last 3 years by public funds from CNPq (Brazilian National Council for Scientific and Technological Development) and Faperj (Carlos Chagas Filho Foundation for Supporting Research in the State of Rio de Janeiro).
(21) In October 2021, Open Soil Atlas will be presented by Elena Ferrari (PhD candidate in Urbanism at Iuav University, Venice) in a seminar about mapping and counter-mapping at the Department of Architecture and Urbanism at the Catholic University of Rio de Janeiro, at the invitation of Prof. Nobre.

(22) https://www.malvernpanalytical.com/de/products/measurement-type/ground-truthing

(23) https://news.mongabay.com/2021/07/global-restoration-now-has-an-online-meeting-point/

(24) https://www.climatefarmers.org/

(25) https://www.feldfoodforest.org/

(26) https://www.notion.so/Open-Soil-Atlas-7c203a31f562463393249b601d6fcec4

# ACKNOWLEDGMENTS

This paper and the research behind it would not have been possible without the exceptional support of our friends, donors, partners, contributors, members and everyone else listed below:

## Open Soil Atlas Members (in alphabetical order)

Fernando Becerra, Soil scientist from Santiago de Chile, possible partner for proliferation and replicability M. Sc. Sara Busnardo, Research & Development Department co-driver, workshop designer, workshop facilitation driver, graphic designer, conclusive data analysis, co-author and designer of the final paper content Lynsey Dunn, Data Management Plan and Data Quality Assurance supporter Liz Eve, Dirver Social Media Department, foto and video documentation, editing and montage artist M. Sc. Elena Ferrari, Networker and workshop facilitator, final paper content co-author Maia Frazier, Project application contributor and reviewer Fenja Freiin Grote, Networker and workshop co-facilitator Selina Gellweiler, Webpage design (Notion) and Impact Assessment supporter Olivia Grandi, Project application contributor Siobhán O'Callaghan, Graphic design and project application content contributor Dr. Ben Purinton, Research and development co-driver and final paper co-autor Alice Secchi, Supporter of graphic design and webpage design Anna Verones, Project manager, contact person with the ACTION Accelerator Team, workshop co-facilitator and final paper co-autor Fabio Volkmann, Impact Assessment survey designer, research & development supporter, workshop cofacilitator, final paper content co-author Victoria Scheidler, impact assessment supporter Mohit Thatte, IT consultant Birgit Sanders, soil ambassador Jilian, soil interested Giuditta, soil ambassador Sybille, soil interested Lucia, soil ambassador Shari Harris-Dunning, general contributor

## Partners

Feld Food Forest Kulturlabor Trial & Error e.V. Climate Farmers Netzwerk Berlin Urban Garden Anstiftung Bürger Schaffen Wissen Bodenschätzen Mikrobiomik Die Bodenmachen BBAW Transformation Haus&Feld Karl-Weise Schule

## **Experts and Advisors**

Dr. Stefanie Albrecht Dr. Jennifer Schulz Dr. Laura Kemmer M.Sc. Kolja Thestorf

## **Community Gardens involved (Berlin)**


Gartenlabor Peace of Land LAX Cafe Schöneberg Gutsgarten Prinzessinnengarten Moritzplatz Prinzessinnengarten Neukölln Allmende Kontor Karma Kultur Himmelbeet WartenGarten Projektes KuBiZ Mitmachgarten im Stadtpark I und am Stadtpark I Stadtgärtnern in Zehlendorf

# TABLES AND GRAPHS

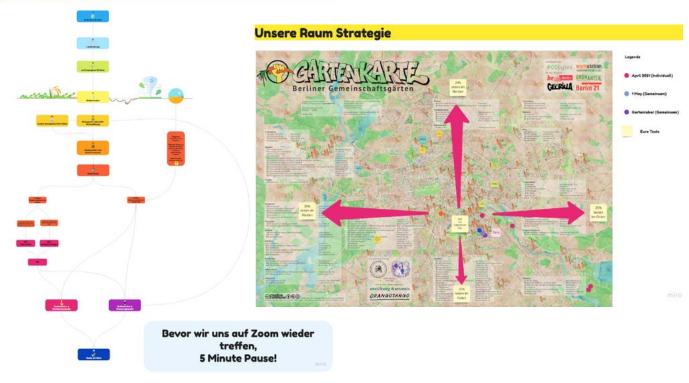
## Table 01\_0SA Soil Protocol

Back and FF evaluation (possibly comparison with essisting open-source Data for actual impact of OSA)	Distribution around Berlin This is possible to check only differ the trist workshop, Neads there were for trageted invitations revew for trageted invitations to the next workshop, in case of poor distribution in the city or or distribution in the city or	Types of green orea sampled have all define the accan speak about whom sails or if we rather have adlected more analysis. The intro if results will samples. The into if results will prove sindcoton shoult the choice analysis.	Evaluation of chosen areas do CSs took for information about the import of evident pollution the import of evident pollution et al. In fordility Do CSs chose areas that potentially look cean and healthy for their tests?	CSs evaluation deriving from newly learned observational skills	showing the proportion between CQ2 copturing (rich in Ba) VS CO2 emitting solls (poor in BA)	Anthropogenic solls (n Berlin >535) and ther self- regeneration felacators	Dark indicates carbon content Dark indicates carbon content comparison measurement and comparison the potential for CO2 wit show the potential for CO2 the adds.	Sordy solit will mostly be tound combined with results door the minus layer on top door the minus layer on top door the properties of the top and and the solit one top optimient out the presence of dog for worker resention in their solit	Iverification of first 8 and Indextract first amount of Organic Matter (OH), currently present.	The bast PH for most of plant or can be benear of and 5.5 or can be accelled and 5.6 addition of the accelled adding addition be accelled adding or optimic must be to accompte elements. Bie for example addites.
References / Somments Links		https://fanitec stotichoefine de/fb./fndees.sec versing ond versing on desting for bring and sec for b				Please see Chapter 7. Frynawr 71 ord 12. Prest Illand Craws 2000b 2000 - Chapter 2000 2000 - Chapter 20000		Here we could also include programmer programmer programmer (oper thom operating) programmer progra	is mark contract and the second contract of t	
Pictures			And	ALL					A DE LA DE L	THE PH SCALE
Toolkit	Smortphone	List of Landuse + description possity taken from <u>mane</u> 3:00 pstures or controons of representative lond use orea ted to the 1-3 rating system	Comera	3-10 pictures or cortoons of representative soli accision states tied to the 1-3 rating system.		Showel and measuring topic 3-50 privates controls of prevenantical set profiles field to the 1-3 climby gat him. Press see Copter 7, Figures 31 contrates of mitorical instrates contrates of mitorical instrates contrates of mitorical instrates	Shoret Shoret see Poys 3 point 5 even thim. Childhardow 3 boint 9 even thim. Childhardow 3 boint 9 even thim. 206 n theorem 2006, even unit	Slovel, water, cher itowing the strate see poop 3 ord 4 here this strate see and the second strates that institutes strates and strates and institutes the second strates	-thor Eper -thor Eper -thor Education -thore (additional) -there (eductional) -there (eductional) -there (eductional) -there is modere part	A shore! a container to hold pol (a becaria copy or unjuling that con becaria copy or unjuling that con tractioner policy that accent tractioner policy acch water filed container (policy acch water filed water mixture with (a spoor or even a wooden materia)
User	Soll beginner	Soil beginner	Soil beginner	Soll beginner	Soil beginner	Soll Intermediate	Soll intermediate	Soil expert	Soil intermedate	Soll intermediate
Difficulty Human Interface + martiphone Some tools (shovel, inegar, etc.) Lab/professional ests	-	ţ.	-	-	-	74	14	м	Ν	7
Citizen Scientist Evaluation arameters (if applicable: 1=good; 2=fair; 5=poor)	Not applicable	<ol> <li>Area is cheady planted and in a less urbon setting.</li> <li>2: Area is in an urban area and the plants do not clothering.</li> <li>2: Area is very urban with lots of trash, shears very urban with lots of trash, nearby roads, and there are no plants.</li> </ol>	Nr of pieces observable on 10x10m on the surface	<ol> <li>Little or no erosion of the topsoil</li> <li>Some erosion of the topsoil is apporent</li> <li>The topsoil is very eroded or non-existent</li> </ol>	1: Many bugs are present (> 10) 2: A free is some agric matter (> 59) 3: Few to no bugs were bund > 4	tricocol larger of target (>10 cm), dark (>10 coord larger of targets) (>10 cm), dark (>10 cm), meller war hank, worksett (>10 cm), meller of targets) (>10 cm), workset (>10 cm), workset (>10 cm), workset obtig) (>10 c	Asing a color to the soil (red, brown, block, gray, ton, etc.)	Types of form the sol frequently some control to the sol frequently some transmission to the solution of the s	Radesfammik (out of Jap) Meritiku, Corkebutert's Samekik, Samekik Samekik Samekik Ovt (Organic Matter) vik	<ol> <li>There is no reaction</li> <li>There is no reaction</li> <li>There as fixed and with either states of the state of the state of the state of the state of the state (Matheng) or basing soda (A.odic)</li> </ol>
How long does in it take to collect?	1 minute: One data point (GPS point)	1-5 minutes One data u point (photo and u rating)	5 minutes	1-5 minutes. One data point (rating)	5 minutes One data 1 point (number of bugs and percentage 1 of organic matter)	5-10 minutes One data point (pholo and rating)	5-10 minutes One 5-10 minutes One topoal, wo data topoal, wo data topoal, wo data topoal at there is dear different dear different present	nutes: One multi dialy multi dialy there is a thren is subsoli	24h	5-10 minutes Che data point if only data point if only points if there is a dear different abored subsol present
What is the method for collection?	Using a simplifying opposite and map day. The instrains of the space was the space of the space and the space and the space and the space of the space and and the space and the space and and space and and space and the space and the space and and space and and space and the space and and	Lood use can high it filtence some valees of the precipite of the area and a comparison with representative photos of cancions. It is not applied on the precipited of the precipited on the vitibut of the precipited on t	Existen and note taking	Compositions with representative protocol or controls Angles 310 photos or composition supergraph form within topolar and parties to heaving ended boar topolar (comp. a ford) roung parks in Berley.	but the number of bogs visible in the solid during all the previous steps the logg spirity, so it prefixe, soli leviers phy. Not provide on repondingle a certarity of of oper, miniter unity, and how type remove.	e vill cost jace only MC, MCO, grank (1 poind) an US, Station MC, Manak (1 poind) an US, Station MC, Manak (2 poind) and Station (2 poind) and station (2 poind) and station (2 poind) best depind and characture (pri in the and in cost the depind in the station (pri in the station of a station (2 poind) and (2 poin	Sector & even the combined of a contraction of a contr	The ridbon test is done on the topol and the subord (where only one is preterin) Set induces the warp colifies in new Start These protected is done on the topol and the subord (where only one is preterin) and and denote the preventione of and is not start the subord of subord core and care day and and tho ally cub start of and colification the subord (no ward the subord of subord care day and and tho ally cub start of subord and colification the subord (no ward the subord of subord care day and and tho ally cub start of subord and colification the subord (no ward the subord care day and and tho ally cub start chart and subord and colification the subord care day and and the subord subord care of care and a subord (no ward the subord care day and and tho ally cub and and colification the subord (no ward the subord care day cub and tho allowed and care and colification the subord (no ward the subord care day and and tho allowed and care and colification the subord (no ward the subord care day and and the colification the subord (no ward the subord care day and and the subord care day and and and care and care and care and a subord (no ward the and and a care cale) and ward and and and and a subord (no ward the and and a care cale and and a care and care and care and care and a subord (no ward in the and and a care cale) and ward ward a cale ward (no ward the and and a care cale and and a care and cale and cale and care and a subord (no ward in the and and a care cale and and a care and cale and cale and cale and a subord (no ward in the and and a care cale and and a cale and cale and cale and cale and a care and and a care cale and and a care and cale and cale and a care and and a care cale and and a care and cale and cale and a care and and a care and a subord ward ward ward and and a care and and a care and and a care and and a care and a care and cale and cale and cale and a cale and a cale and and a cale and and and a care and and and and and and a cale and and a cale and a cale and and and and and and and an	1. The half of pir of soil 2. The shall of pir of soil 3. The shall of pir of soil 4. The shall be a solution of the shall be	The part Mellin where declares (Process or code) and or interpret and the declares (Process or poper of and the three Interpretation and the control of the
What is the meaning and importance?	Sootially reference the soil data for making more without a location, the data is meaningless	<ol> <li>Lond use can high influence same volues ( the analyzed soil like pH and day content.</li> </ol>	Citizen scientsis may indice other things doout the scientsis may indice other things pollution (see plositios) or they may have notes about the testing, th would be good to have a plote in hold such notes that don't fit in o her categories	Soil enciron reduces the productive potential of solis through humen losses, loss of organic mattler, reduced potential rooting depth, and lower available water- holding coporty.	The biological octivity is an important factor indicating the cyclith and the cyclith and the cyclith A healthy and has more biological activity. (c meaning more bags importing and and with applicit activity and and and within a pageting proce bags importing the their activity and and and and within a decempore and rought writter, the	The soil profile is an important tool in the soil profile is an important tool in profile, we can span valuable import in too profile, we can span valuable important profile with the profile of the soil changes.		Self trating is the worp of fields in por- board offenctions the periodical contentions of dis- transferred and the self transferred period trans- material branch of effective transferred to an optimized on the self transferred transferred to a big influence on start of control and effective distributions and the self transferred to and distributions and the self transferred to and control and the self transferred to and and transferred transferred to and and the meteric for example, or add with more and distributions and and the low opport controls where we period for the meteric highlight or opport of meteric the more ochilogies or goal of the transferred transferred to a self or the the meteric highlight or opport of meteric the section of the self or the self of the transferred transferred to a self or the self of the transferred transferred to a self or the self of the transferred transferred to a self or the self of the transferred transferred to a self or the self or the transferred to a self or the self or the self of the transferred to a self or the self or the self of the transferred to a self or the self or the self of the transferred to a self or the self or the self or the self of the transferred to a self or the self or the self or the self of the transferred to a self or the self or the self or the self of the transferred to a self or the self or the self of the self or the self of the transferred to a self or the self or the self of the self of the self or the self of the self	To exibility the proportion of Co <sub>24</sub> still and the set of the set of the still of the set of the s	The phi tells us how discline (basic) or occ assel is (now more) free lones of hydrogen meeres on There and The analogical for the couldant heating bloar growth and for the couldant of numents. A way basic or very code cal of numents. A way basic or very code cal or numents.
Data Type	GPS location	Photo and 1-3 L		1-3 rating	Rating and number of bugs	Photo and 1-3 rating	Photo and description	Description and type	Picture with meter Jar ceuts and percentages	Rating
Test Name	Soil Coordinates	and use	Anthropogenic impact. Description	soll ero sion	Biological activity	Sail profile	Soll Color	Soil Terture() Ribbon Method	Soli Testure(i) Jor Test	H H
Soil Test	-	2	n	ন	ιn	v	~	σ	o 7	0

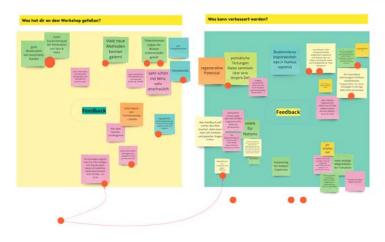
## Table 02\_Online Workshop flow





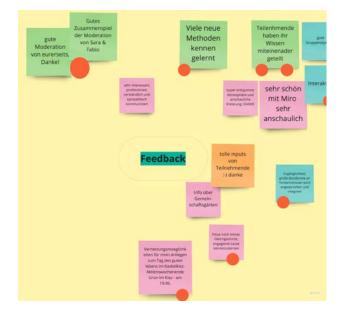


5\_Feedback





miro





## Table 03\_User Manual (Printable Version, EN)

## **Open Soil Atlas** Soil Testing Manual


-Smartphone Edition-




Head outside and find the location where you would like to test the soil, then follow this simplified manual.


Full details of the tests can be found on our webpage: https://www.notion.so/Overview-of-tests-88e713d1eca943f5a51556db6a89e5ac



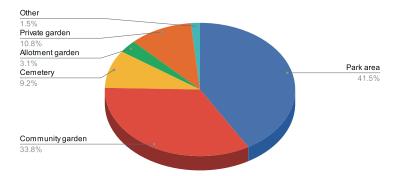






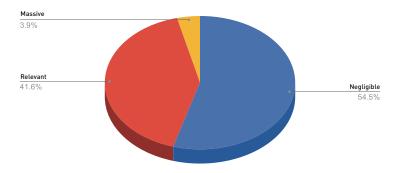


## Types of tested green areas

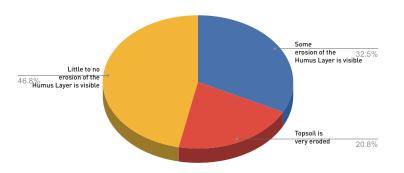


#### Anthropocenic impact

in terms of presence of non-biodegradable human litter

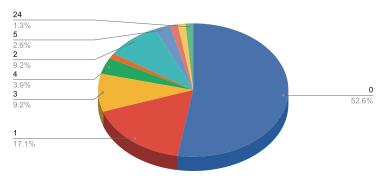


#### Soil erosion



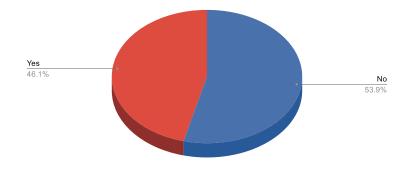
#### **Biological activity**

Earthworm count



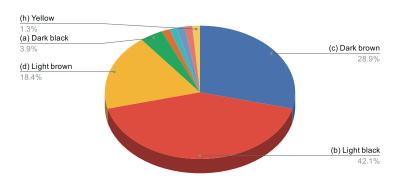
#### Soil profile

revealing the stratification of humus layer on geological soil.



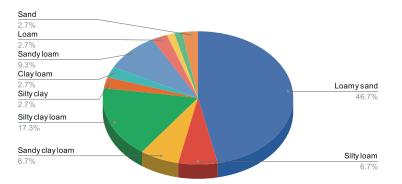
#### Soil colour

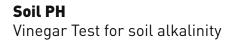
The darker, the more carbon content in the soil.



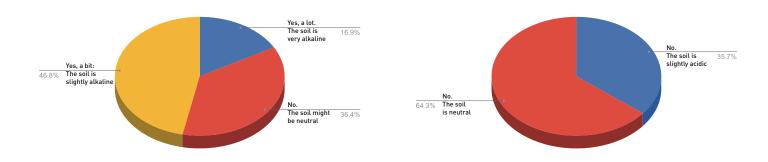
#### Soil texture

revealing the physical structure of the soil



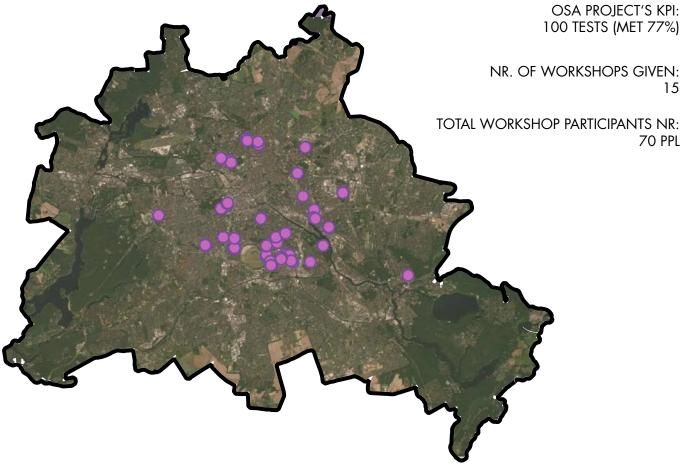


**Soil PH** Baking soda Test for soil acidity



#### **Berlin Map** Source: EpiCollect5, Open Soil Atlas\_ACTION 2021

## 77 ENTRIES COLLECTED IN THE URBAN AREA OF BERLIN

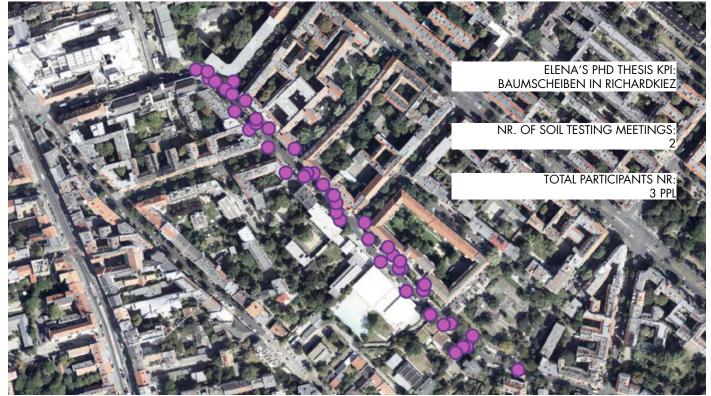


TIMEFRAME\_28TH MARCH - 26TH AUGUST 2021

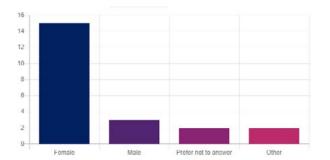
## HD Map Example

Source: EpiCollect5, Open Soil Atlas\_Street Greenery

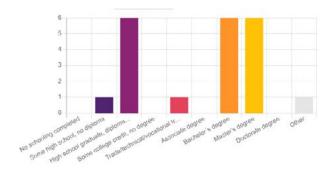
## 44 ENTRIES COLLECTED IN SOUTHERN DONAU STRAßE, BERLIN



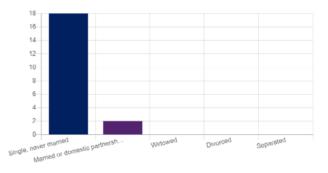
TIMEFRAME\_19TH-20TH AUGUST 2021



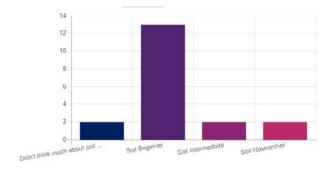
# **Graph 1:** Gender distribution from participants who took the Coney survey



**Graph 3:** Educational background from participants who took the Coney survey

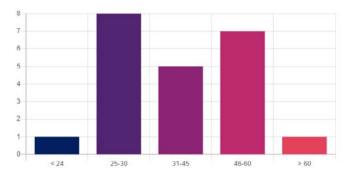


# **Graph 5:** Marital status from participants who took the Coney survey

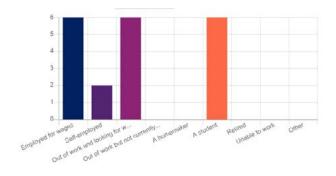


**Graph 7:** Background soil knowledge from participants who took the Coney survey

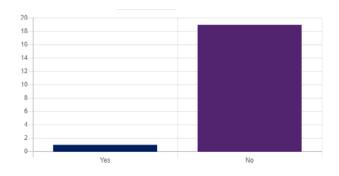
# Table 05\_Impact Assessment Survey Visualisation (Coney)



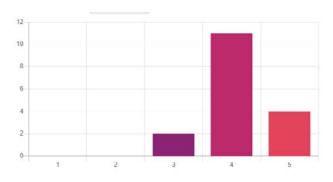
**Graph 2:** Age distribution from participants who took the Coney survey



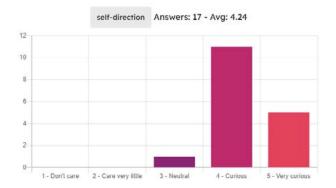
**Graph 4:** Employment from participants who took the Coney survey



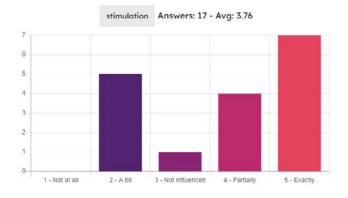
**Graph 6:** Amount of children had by participants who took the Coney survey



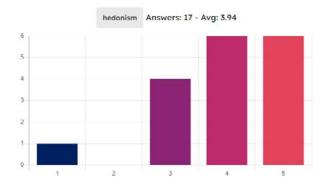
**Graph 8:** Expectation on how much to learn during the participation on the Open Soil Atlas project



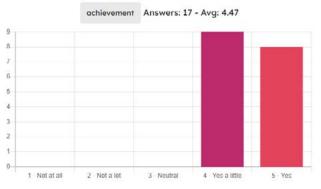
# **Graph 9:** Interest in soil fertility and soil health from participants who took the Coney survey



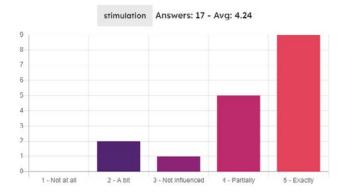
**Graph 11:** Responses to the question: Do you think your participation is an opportunity to challenge yourself?



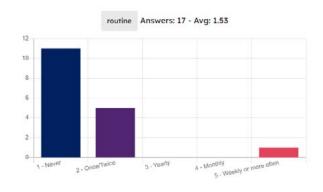
**Graph 13:** Responses to the question: Does your participation in the Open Soil Atlas project make you feel good about yourself?



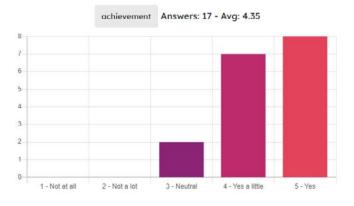
**Graph 15:** Responses to the question: Does your participation in the Open Soil Atlas project represent an opportunity to do something meaningful?



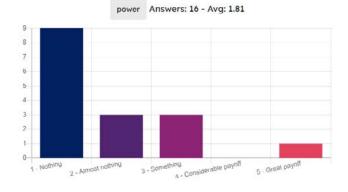
**Graph 10:** Responses to the question: Did you join the Open Soil Atlas project to have the possibility to do something new?



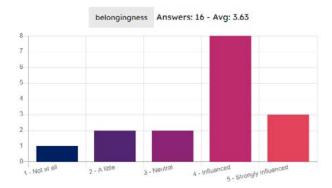
**Graph 12:** Responses to the question: Have you ever done soil testing before joining Open Soil Atlas?



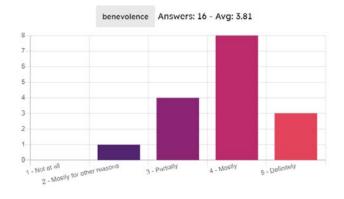
**Graph 14: R**esponses to the question: Does participation in the Open Soil Atlas project help you to improve your skill sets?



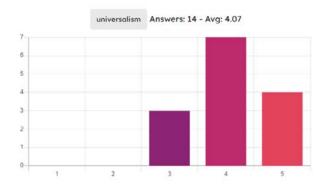
**Graph 16:** Responses to the question: Do you expect something in return from your participation in the Open Soil Atlas project?



**Graph 17:** Responses to the question: Is your participation in the Open Soil Atlas project influenced by the desire to meet people with similar interests?



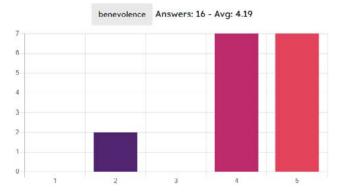
**Graph 19:** Responses to the question: Do you participate to contribute and help scientific research?



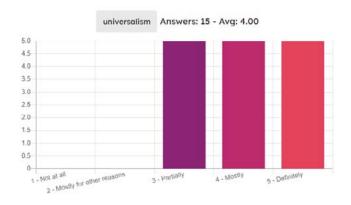
**Graph 21:** Responses to the question: How much do you see your participation as a possibility to raise public awareness to the soil health, fertility and degradation topics?



Graph 23: Durations (seconds), Dates, Hours and Languages for taking the survey



**Graph 18:** Responses to the question: How much do you see your participation in the Open Soil Atlas Project as a good thing to do?



**Graph 20:** Responses to the question: Do you participate in the possibility of making data about soil testing more accessible?



**Graph 22:** How much are you motivated in participating in the Open Soil Atlas project?

